The North Whiteley Development area

- 3500 dwellings
- 2 primary schools
- 1 secondary school
- Affordable housing
- Allotments, playing fields, children's play areas, community facilities
- Linking to existing retail, employment and leisure facilities in the town centre
- New highways infrastructure

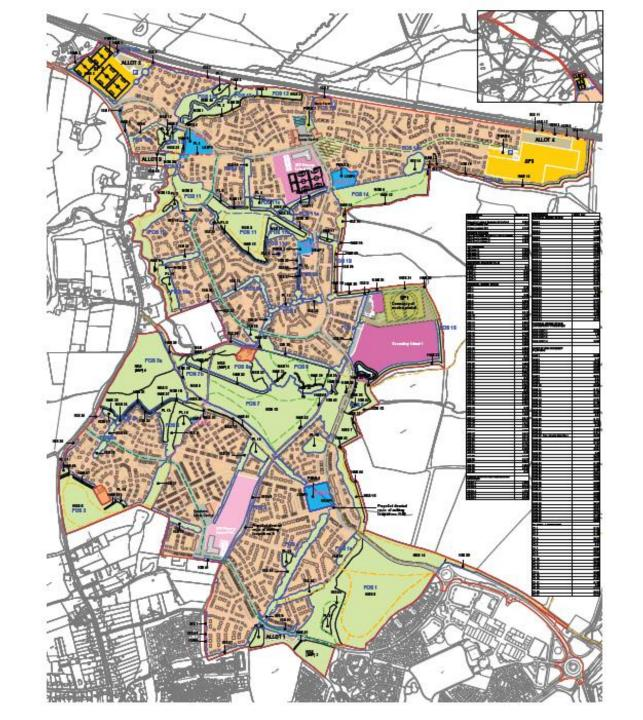
Planning History

- North Whiteley identified in regional planning for some years
- Allocated in Winchester Local Plan 2012 2031
- Planning Application 2015 outline plus highway works
- Planning Committee resolve to grant permission
 October 2015 subject to Section 106 agreement
- November 2017 S106 agreed and ready for signature

Who's involved in decision making?

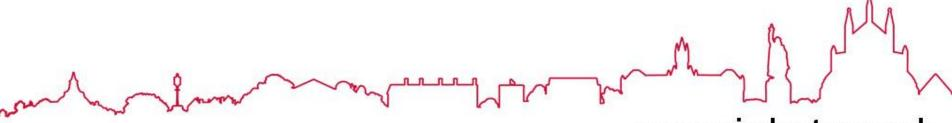
- Winchester City Council local planning authority
- Hampshire County Council highway and education authority
- Development consortium Taylor Wimpey, Bovis, Crest, landowners
- Statutory consultees Natural England, Highways England
- Key stakeholders Whiteley Town Council,
 Curdridge Parish Council, neighbouring authorities






What is the Section 106 agreement?

- A legal agreement which obliges the developers to provide necessary infrastructure to ensure the needs of new residents can be met
- Can only relate to additional requirements not making up existing shortfalls
- Can be money or things they must provide or build
- It's not a tax



How does the S106 work?

- The public bodies and developers agree when the development will start to have an impact on existing services – which is usually when a number of people have moved in. This creates the 'trigger'.
- The practical implications are worked out can't have a school if there is no road to get to it
- Consideration is given to cost and cashflow if upfront costs too high, development won't start
- Terms are set down in Section 106 agreement



NorthWhiteley

Highways Update

Neil Thorne, Director of Transport, Peter Brett Associates LLP

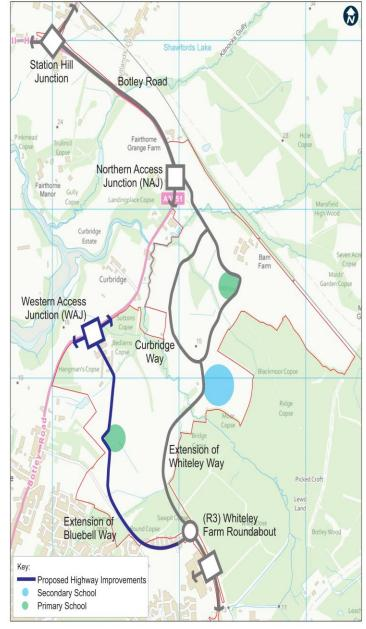


North Whiteley
Overview Plan
November 2017
North Whiteley Consortium



Transport Strategy: Highways

- Significant on-site and off-site highway infrastructure:
- 3 primary routes through development (Bluebell Way ext, Whiteley Way ext and Curbridge Way)
- Improvements to Whiteley Way, between R3 Whiteley Farm roundabout and R1 Parkway South
- Contributions towards HCC R1/J9 scheme
- 2 signal controlled junctions onto A3051 Botley Road
- Signalise Station Hill / Botley Road junction (or contribute to HCC Botley Bypass roundabout)
- Improvements to Botley Rd, Botley village, Swanwick Lane, Leafy Lane and Segensworth Roundabout
- Agreed at Planning Committee to expedite delivery, secured through £14m Solent LEP funding



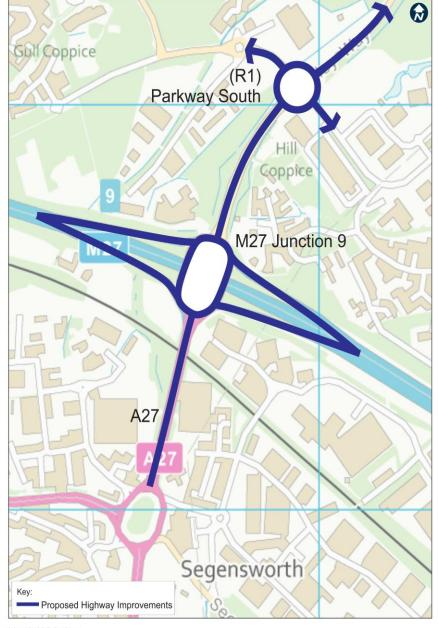
North Whiteley
Package 1 - Bluebell Way
November 2017
North Whiteley Consortium



Highways Package 1

Bluebell Way to Botley Road

- Delivery of priority highway infrastructure for Whiteley
- S106 requirement to complete by 1,075 occupations
- LEP Funding allows for earlier completion: 18 months from commencement (by end 2019)
- Works to start at each end, providing early access to new Primary School site

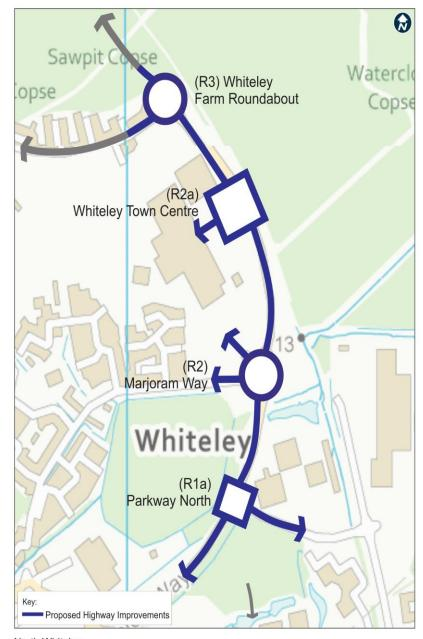


North Whiteley
Package 2 - HCC Whiteley Way / J9
November 2017
North Whiteley Consortium



Highways Package 2

- HCC Whiteley Way R1 / M27 J9
- Since Committee, HCC successfully awarded Highways England funding to deliver £20m improvements at J9 and Parkway South
- Consortium contributing £3.8m towards scheme through s106
- Works are currently being planned for delivery between 2018 and 2021. The detail of the programme is currently being developed so as to dovetail with other works including M27
- HCC Consultation 16th November @ Solent Hotel



North Whiteley
Package 3 - NWC Whiteley Way
November 2017
North Whiteley Consortium



- Highways Package 3
- NWC Whiteley Way (R3 R1a)
- \$106 requirement to complete by 1,200 occupations
- LEP Funding allows for earlier completion: 12 - 24 months from commencement (Spring / Summer 2020)
- Exact sequencing subject to technical coordination with HCC scheme
- Agreed objective to improve R1a ASAP.

Highways Position

- 1. Significant expenditure by Consortium ahead of planning permission to derisk and expedite delivery
- 2. We have certainty on Bluebell Way
- 3. We have certainty on the design of J9/R1
- 4. We have certainty on the design of R3 R1a
- 5. We cannot be certain at this time as to when each specific section of Whiteley Way will be built
- 6. The Consortium and HCC need to remain flexible on the exact sequencing of works to WW to:
 - a) Minimise disruption to traffic
 - b) Ensure access to/from Whiteley and to/from Solent Business Park is maintained throughout
 - c) Ensure works are done safely
- 7. Agreed objective to improve R1a ASAP
- 8. Continue dialogue with HCC and HE
- 9. Consortium aim to have oven-ready contracts for R3 R1a by Spring 2019

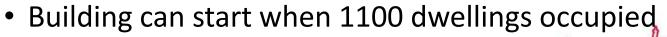
Community facilities

- 2 primary schools
- 1 secondary school
- Play areas
- Allotments
- Sports pitches
- Community building
- Countryside for public access and conservation
- Community development activities



Education

- Total of £42million contributions
- First primary school southern area.
 - Existing Cornerstone school relocated
 - 3 forms of entry
 - Target opening September 2020
- Second primary school northern area
 - 2 forms of entry
 - Building can start when 1700 dwellings occupied
- Secondary school
 - Up to 8 forms of entry



Timetable

Site clearance for access

Mobilisation

First highway works

First housing occupations

Junction 9 works commence(?)

Primary School 1

Continuing delivery

by Feb 2018

June 2018


September 2018

Spring 2019

Summer 2019

September 2020

5 - 10 years



Role of the North Whiteley Forum

 2010 – 2015 helping to shape masterplan, design code, community

infrastructure

2015 – 2017 awaiting planning decision

• 2017 onwards feedback on planning issues

information on development progress

feedback on issues and options

Responding to concerns

overseeing community development

activities



